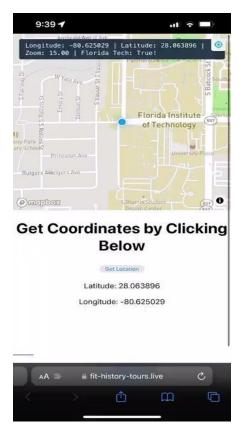
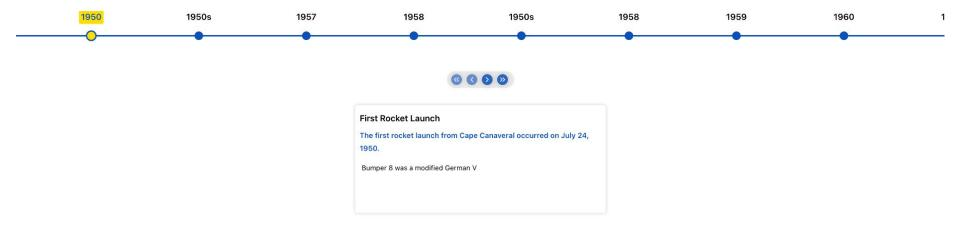
Milestone #3 Evaluation

Florida Tech History Tours

Add GeoLocation Button to Map View

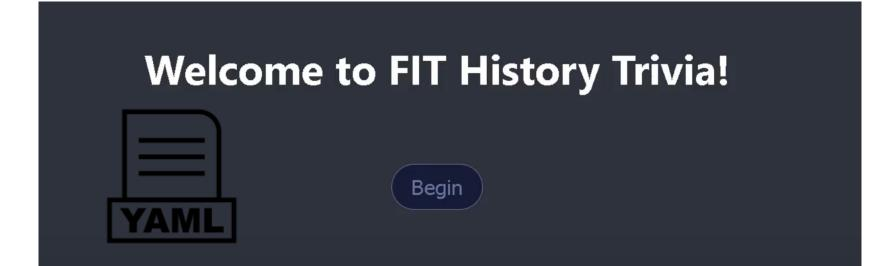


Add Historical Facts to App

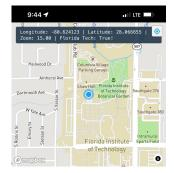


https://fit-history-tours.live/

Load Trivia Questions into UI



Collect Coordinates for Building/Locations on Campus

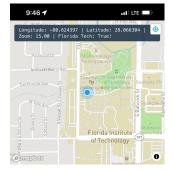


Get Coordinates by Clicking Below

Get Location Latitude: 28.066655 Longitude: -80.624123



Pantherium



Get Coordinates by Clicking Below

> Get Location Latitude: 28.066304 Longitude: -80.624397



Admin Building



Get Coordinates by Clicking Below

> Get Location Latitude: 28.064561 Longitude: -80.623857



Crawford Entrance

Advisor & Client Feedback

Client:

- Enthusiastic about the timeline implementation
- Impressed with the periodic geolocation and active display on the map
- Tagging data to allow for filtering or "category tours"

Advisor:

- Trivia could pop in from the side as a panel to not make the user not need to navigate away from the homepage
- Use address API to possibly get the latitude and longitude of buildings

Current Progress Matrix

Task	Completion	Grant	Cam	Matt	Tyler	To Do
Add GeoLocation Button to Map View	100%	0%	0%	0%	100%	
Add Historical Facts to App	100%	0%	70%	0%	30%	
Load Trivia Questions into UI	40%	30%	0%	0%	10%	Reformat YAML and route into main UI
Collect Coordinates for Building/Locations on Campus	30%	0%	0%	0%	30%	Continue collecting coordinates
Build Out Historical Database	45%	0%	5%	90%	5%	Continue gathering content
Trivia UI Implementation	80%	40%	50%	0%	10%	Implement Upstream Changes
Game Question Generation	50%	5%	10%	15%	20%	Generate more trivia questions
Begin to Collect Historical Research	100%	20%	20%	40%	20%	

Next Milestone Matrix

Task	Grant	Cam	Matt	Tyler
Add Initial Routing	5%	5%	5%	85%
Add Map Layovers	5%	85%	5%	5%
Begin Other Game Implementation	85%	5%	5%	5%
Build Geofences for Buildings	5%	5%	85%	5%

Questions?